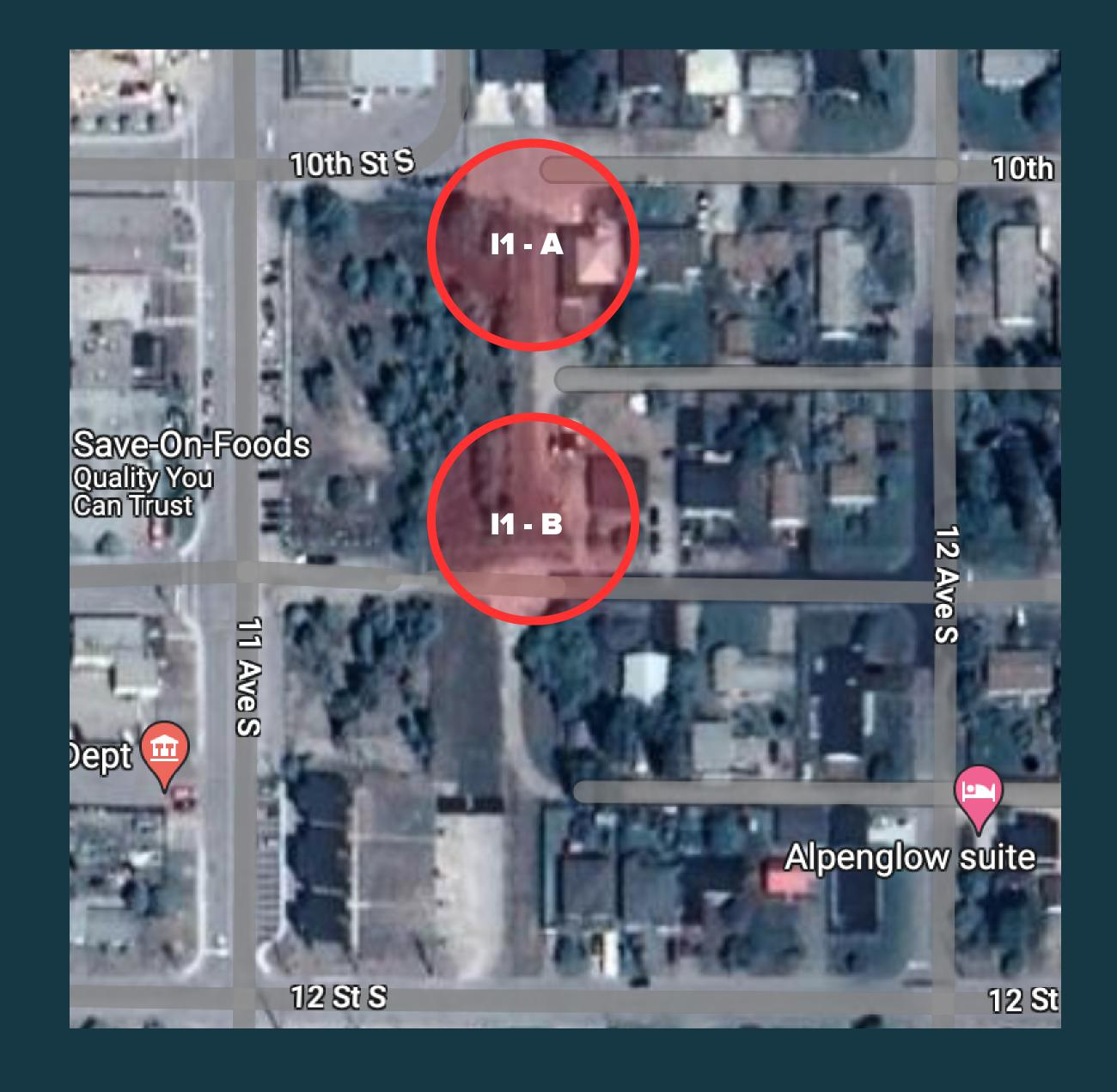
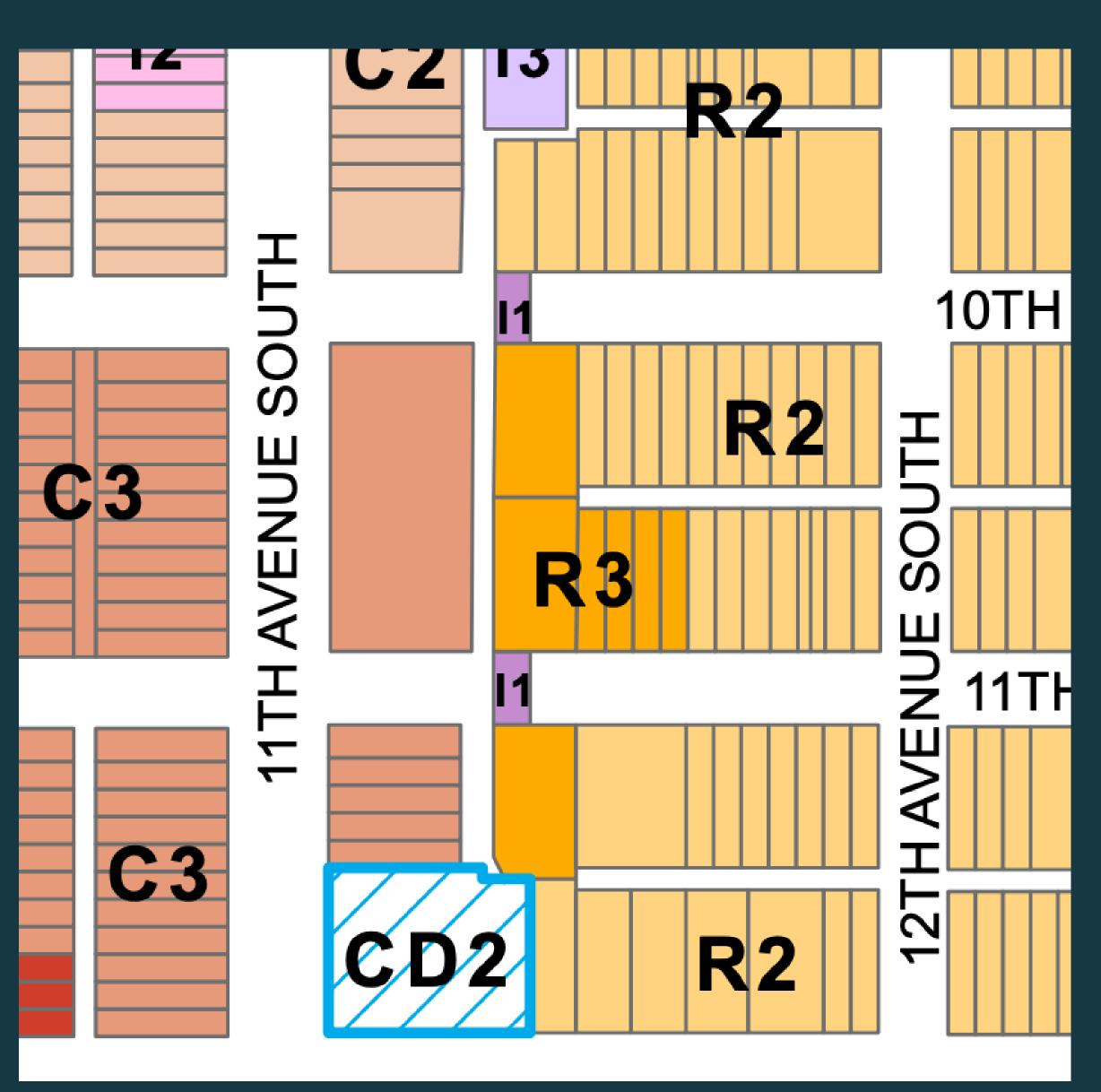
Locations: Revised trail concept



I1 A/B - Parallel11th Avenue South

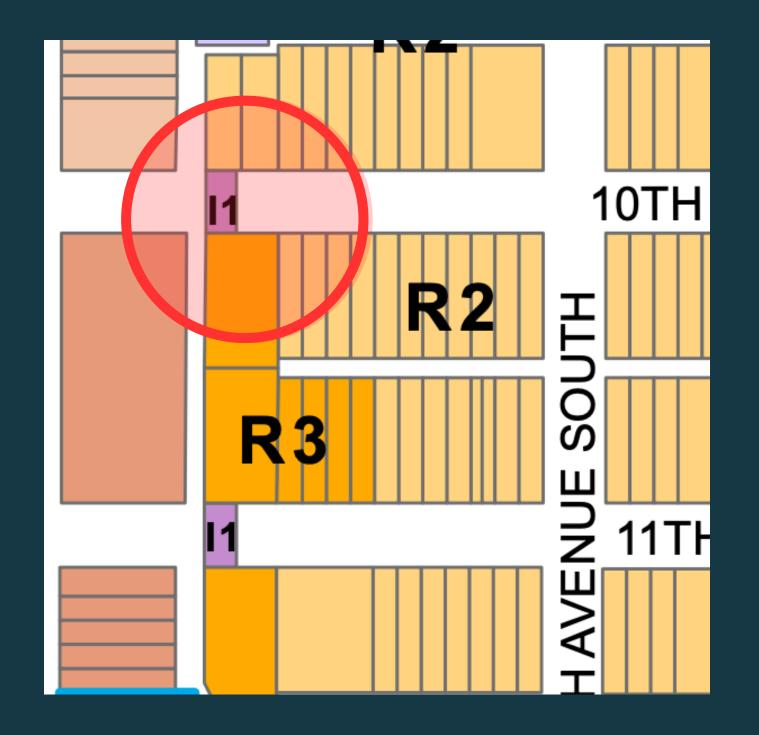
Zoning: I1, Community Community Utilities and Services






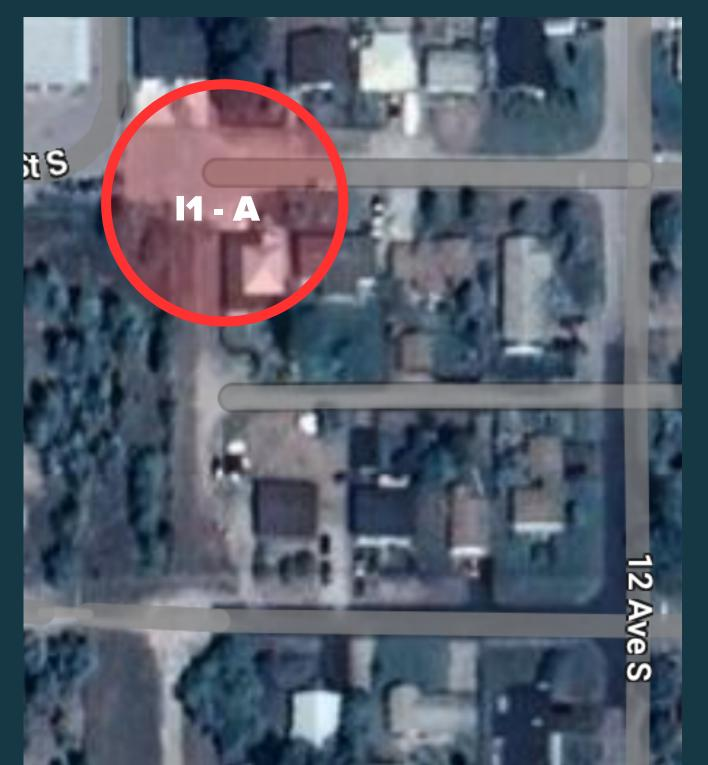


I1 A - Parallel 11th Avenue South




I1 - A North view from laneway



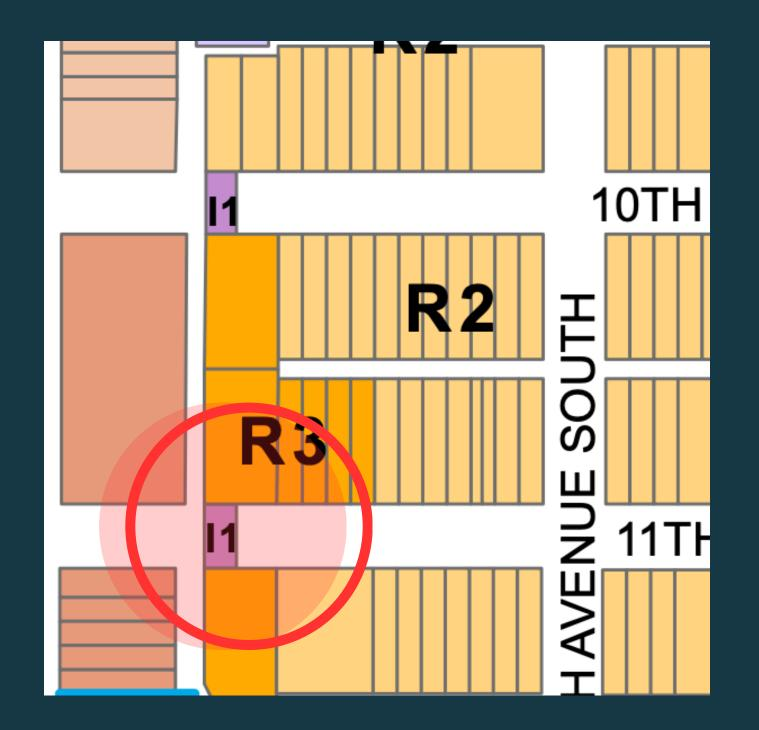


I1 - A South view from 10th St South






I1 / B - Parallel 11th **Avenue South**



I1 - B North view from 11th St South





I1 - B South view from laneway





I1 A/B - Parallel 11th Avenue South

Zoning: I1, Community Community Utilities and Services

Distance from Golden centre: 500m

Walking time: 7 minutes

Drive time: 1 minutes

Benefits

- Central location
- Meets criteria for town development goals & active transportation plan
- Parking close by
- Potential expansion into private brownfields site listed as C3
- Within regrenerative Downtown South area

Constraints

- Smaller land parcel
- Access to space when fire department blocks 11th Avenue South
- Adjacent to residential, potential high impact on residents with minimal buffer
- Within main town flood hazard area

